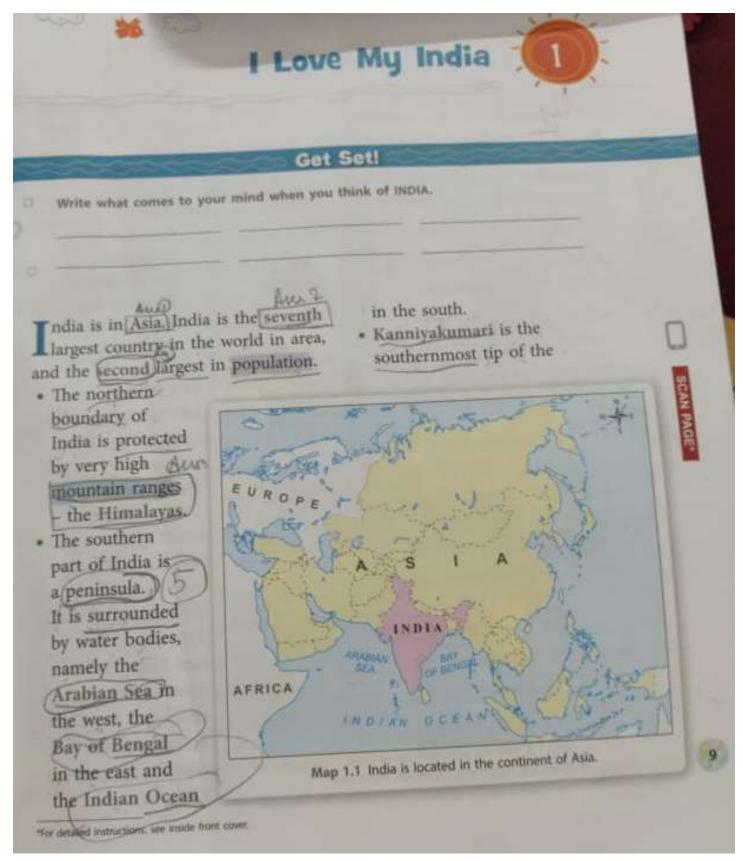
Worksheet 4

Subject: - Social Studies

Class: - IV Teacher: - Mrs. Monika

Name: _____ Class & Sec: _____ Roll No. ____ Date: 15.04.2020


Chapter 1: I love My India





This is the famous Vivekananda Rock Memorial at Kanniyukumari (Tamii Nadu).

mainland of India. However, the southernmost tip of the country is



The boundary between India and Pakistan is called Radcliffe Line.

Indira Point. It is in Andaman and Nicobar Islands. Locate these places in Map 1.2.

 India shares land boundaries with Pakistan, Afghanistan, China, Nepal, Bhutan,

> Myanmar and Bangladesh.

 Our neighbours across the sea are Sri Lanka and Maldives.

POLITICAL

India became an independent country on 15 August 1947. Today India is a union of 28 states and nine Union Territories, including the National Capital Territory of Delhi (see Map 1.2). The names of all the states and the Union Territories, and their capitals, are given in Table 1.1.

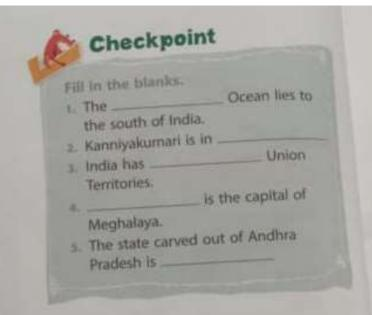


Map 1.2 This is a political map of India. It shows the states and the Union Territories.

	-		-	No.	-
	-	100			
				AL MAR	
	200	Table 1.1 STATES AND UNION T			apital
	State	Capital	Sta		
	All and the second second	Amarayati	an Raj	astnan	aipur
	Andhra Pradesh Arunachal Pradesh	Itanagar		N. H. L.	Gangtok
		Disput		THE PROCESS	Chennal Hyderabad
	Assam	Patna		langana	Agartala
	Chhattisgarh	Raipur		ipura	Dehra Dun
	Goa	Panaji		ttarakhand Ittar Pradesh	Lucknow
7	Gujarat	Gandhinagar		Vest Bengal	Kolkata
	Haryana	Chandigarh*			
	Himachal Pradesh	Shimla		Union Territory	Capital
6	Jharkhand	Ranchi	0	Andaman and	
	Karnataka	Bengaluru		Nicobar Islands	Port Blair
5	Kerala	Thiruvananthapuram	0	Chandigarh	Chandigarh
5	Madhya Pradesh	Bhopal	0	Dadra and Nagar Haveli	Silvassa
5	Maharashtra	Mumbai		Daman and Diu	Daman
	Manipur	Imphal	0	Jammu & Kashmi	A COLUMN TO STATE OF THE PARTY
	Meghalaya	Shillong	0	Jaminu & Rasian	Jammu*
9	Mizoram	Aizawl	0	Ladakh	Leh
	Nagaland	Kohima	0	Lakshadweep	Kavaratti
0	Odisha	Bhubaneswar	0	National Capital	
2		Chandigarh*	-	Territory of Dell	UT 100 100 100 100 100 100 100 100 100 10
20)	Punjab		6	Puducherry	Puducherr

Here are a few more facts,

- · Rajasthan is the largest state in area. Goa is the smallest.
- · The seven states in north-eastern India are called the Seven Sisters. These are Arunachal Pradesh, Assam, Manipur, Meghalaya, Mizoram, Nagaland and Tripura.
- Telangana was carved out of Andhra Pradesh. Hyderabad is the capital of Telangana. Amaravati is the capital of Andhra Pradesh.





Map 1.3 This is a physical map of India. It shows landforms.

PHYSICAL DIVISIONS

The landforms of our country vary from place to place. India can be broadly divided into five physical divisions (see Map 1.3).

- · The northern mountains
- · The plains northern and coastal
- · The western desert
- · The southern plateaus
- · The islands

We will read about these physical divisions in the next four lessons.

population mountain range mainland

the total number of people living in a country

a group of mountains

the major part of a country that does not include the islands



Quick recap

- India is located in Asia. It is surrounded by the Himalayas and three large water bodies.
- Pakistan, Afghanistan, China, Nepal, Bhutan, Myanmar, Bangladesh, Sri Lanka and Maldives are our neighbours.
- There are 28 states and nine Union Territories in India.
- India can be divided into five physical divisions the northern mountains, the northern and coastal plains, the western desert, the southern plateaus and the islands.



Read and answer



A	Tick (√) the correct answers.	
-	Which is the southernmost tip of India?	

- d. New Delhi a. Kerala ____ b. Indira Point ____ c. Puducherry
- 2. Which of these countries is not one of our neighbours?
 - d. Bhutan c. Sri Lanka a. Iran ____ b. Pakistan
- 3. How many states are there in India? c. 25 b. 36
- 4. Kavaratti is the capital of which Union Territory?
 - Assam ____ b. Puducherry ___ c. Lakshadweep ____ d. Kerala

The underlined word in each sentence is incorrect. Write the correct word.

- 1. India is in Africa.
- The northern boundary of India is protected by the Alps.
- Silvassa is the capital of both Punjab and Haryana.
- Maharashtra is the largest state of India.
- s. The capital of Telangana is Amaravati,

Read the above content carefully:

Fill	in	the	h	lan	ıkcı

- 1. The _____ Ocean lies to the south of India.
- 2. Kanniyakumari is in ______
- 3. ______ is the capital of Meghalaya.
- 4. The southernmost tip of India is ______
- 5. Kavaratti is the capital of _____

Q2: Write the capital of the following Union territories:

- 1. Andaman and Nicobar islands
- 2. Chandigarh
- 3. Dadra and Nagar Haveli
- 4. Daman and Diu
- 5. Jammu and Kashmir
- 6. Ladakh
- 7. Lakshadweep
- 8. National Capital Territory of Delhi
- 9. Puducherry

Q3: Answer the following questions:

- 1) Write the names of the water bodies that surround India.
- 2) Write the names of any five of our neighbouring countries.
- 3) Which Union territory has got two capitals?
- 4) Write the name of the 'Seven Sisters'. In which part of India are they located?

Answer:

- 1. Indian
- 2. Tamil Nadu
- 3. Shillong
- 4. Indira Point
- 5. Lakshadweep

Ans2:

- 1) Port Blair
- 2) Chandigarh

- 3) Silvassa
- 4) Daman
- 5) Srinagar, Jammu
- 6) Leh
- 7) Kavaratti
- 8) Delhi
- 9) Puducherry

Ans3: 1) The water bodies that surround India are

- 1. The Arabian Sea
- 2. The Indian Ocean
- 3. The Bay of Bengal
- 2) Five of our neighbouring Countries are
- 1. Pakistan
- 2. China
- 3. Nepal
- 4. Bhutan
- 5. Bangladesh
- 3) Jammu and Kashmir has got two capitals
- 4) The 'Seven Sisters' are:
 - 1. Arunachal Pradesh
 - 2. Assam
 - 3. Manipur
 - 4. Meghalaya
 - 5. Mizoram
 - 6. Nagaland
 - 7. Tripura

They are located in the north eastern part of India.